# Potential I-55 Improvements at Airport Road and at IL Route 126/Essington Road

Community Advisory Group
Meeting #4
January 31, 2012





#### Introductions





## VILLAGE OF PLAINFIELD













## Meeting Agenda

- Update Project Status
- Review CAG #3 Meeting
- Present the Evaluation Process
- Initial Range of Alternatives
- Fatal Flaw Screening Results
- Recap and Next Steps
- Open to Comments





## **Phase I Study Process**

Roadway and Traffic

Safety

Human and Natural Environment

Data Collection

Purpose And Need Develop
Range of
Alternatives

Develop
Alternatives
to be Carried
Forward

Refine Preferred Alternative

Approval of Preferred Alternative

**Public and Agency Coordination** 

Drainage and Stormwater

Bridges and Structures





### **Project Schedule**



Alternative Development

Preferred Alternative

#### STUDY PROCESS BEGINS (OCTOBER 2010)

· Project Introduction with Villages

#### PUBLIC INFORMATION MEETING

- ·CAG #1 Inventory Project Context
- ·CAG #2 Problem Statement
- ·CAG #3 Purpose & Need, Alternative Development
- ·CAG #4 Evaluation Measures & Range of Alternatives

#### PUBLIC MEETING

- CAG #5 Present Feasible Alternatives & Further Evaluation Measures
- •CAG #6 Present Alternative Evaluation/Alternatives to be Carried Forward

#### PUBLIC MEETING

CAG #7 - Comments on Preferred Alternative from PM

#### PUBLIC HEARING

STUDY CONCLUDES - PREFERRED ALTERNATIVE GENERAL AGREEMENT (2013)

February 22, 2011

January 2012

**WE ARE HERE** 

Summer 2012

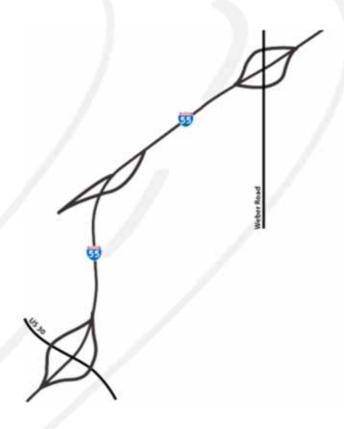
Spring 2013



#### CAG Meeting #3

#### Meeting objectives:

- Review of the Draft Problem Statement
- Purpose and Need
   Statement Development
- Engineering Toolbox
- Alternative Development









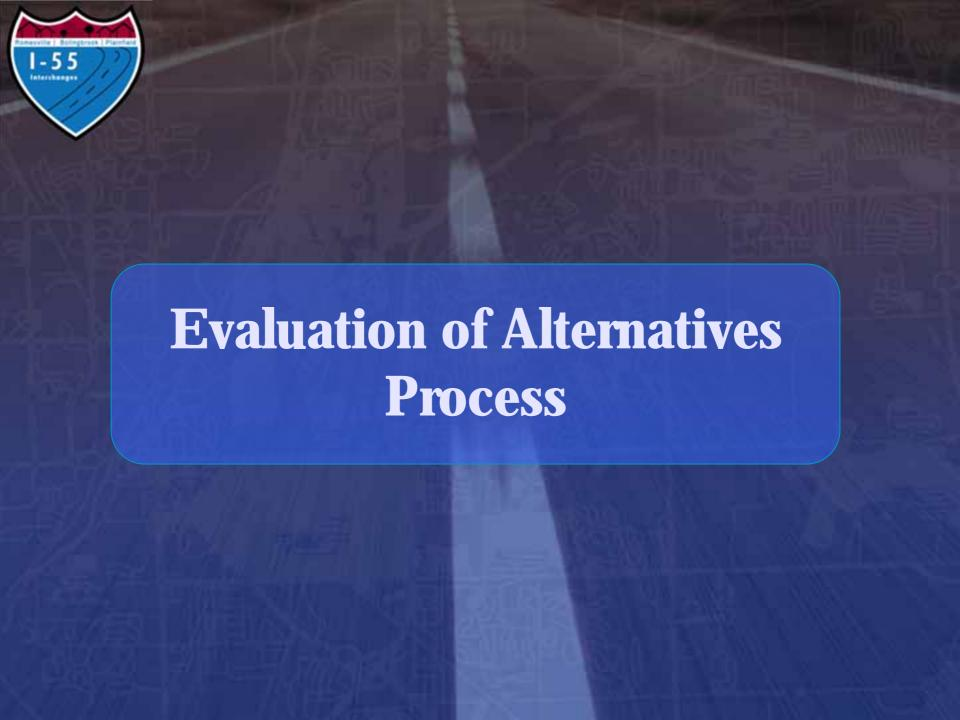
#### **Alternative Creation**

- Prior Feasibility
   Studies
- CAG Member input
- Village Technical Input
- FHWA Input





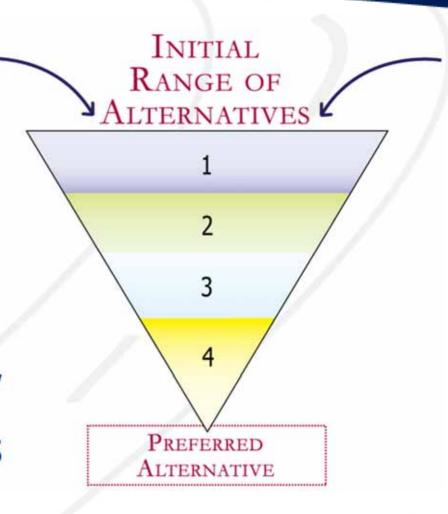






#### **Evaluation Factors**

- 1 Fatal Flaw Factors
- 2 Purpose and Need
- 3 Operational Factors or Characteristics
- 4 Social/Community/ Environmental Factors









#### **Fatal Flaw Factors**

- Major direct impacts to land use
  - o Residential
  - o Business
- Interchange Access Requirements
  - o Minimize impact to traffic operations on I-55
  - Desirable to provide for traffic movements in all directions
  - o Two mile separation desired in urban areas







### Purpose and Need Factors

- Does it Improve Regional Connectivity?
- Does it Accommodate Community and Regional Growth?





#### Operational Factors or Characteristics

- Safety Improvements
- Capacity Improvements
- Operational Efficiencies LOS and Weave Issues
- Limited Additional Access Points
- Minimal Design Criteria Exceptions
- Accommodates Truck Access







## Social, Community & Environmental Factors

- Right of Way Area Required
- Number of Displacements Business or Residential
- Wetland Impacts
- Floodplain/Floodway Impacts
- Water Quality/Water Resources Impacts
- Section 4(f) Impacts

- Historical
- Off-site Detention Impacts
- Noise Impacts
- Natural Resources
- Threatened & Endangered Species
- Community Support
- Socio/Economic Impacts
- Estimated Construction Cost





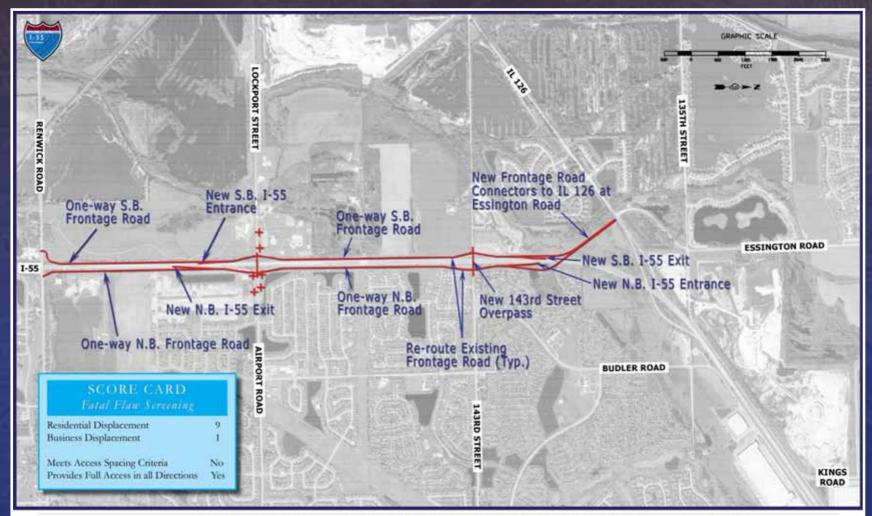






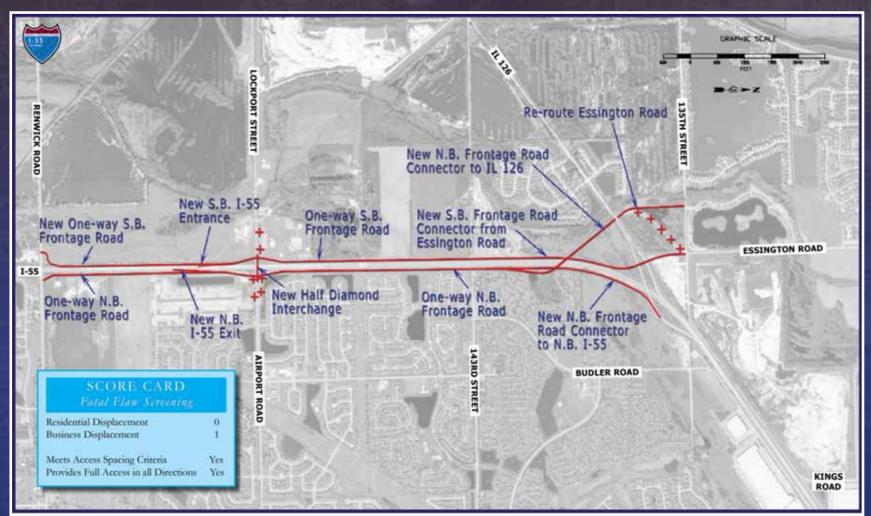
ALTERNATIVE 1 - Airport Road Diamond Interchange with 143rd Connector. No change at IL 126.





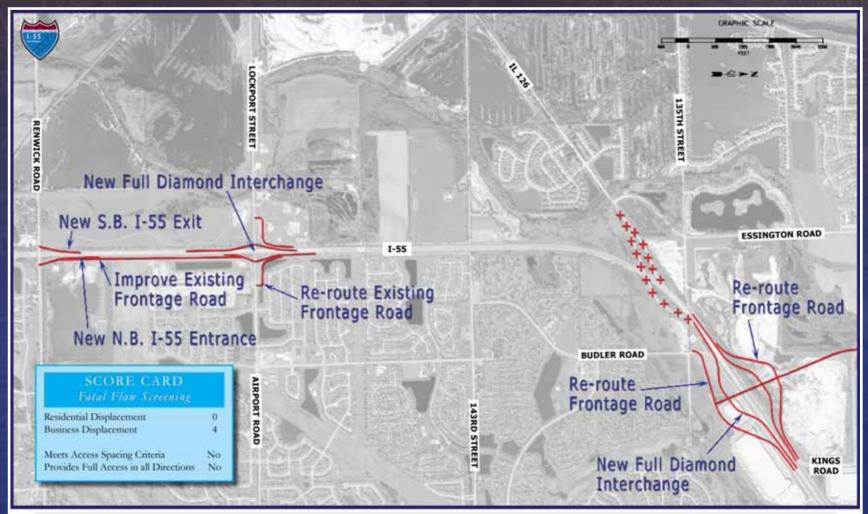
ALTERNATIVE 2 - Spread Diamond Interchange at Airport Road & 143rd Street with One-way Frontage Roads from Renwick to Essington.





ALTERNATIVE 3 - Spread Diamond Interchange at Airport Road & IL 126 with One-way Frontage Roads from Renwick to Essington.





ALTERNATIVE 4 - Diamond Interchange at Airport Road, Diamond Interchange at Budler Road, & Half Diamond Interchange at Renwick Road.





ALTERNATIVE 5 - Single Point Urban Diamond Interchange at Airport Road. No Change at IL 126.





ALTERNATIVE 6 - Access Ramps at Kings Road, Re-Route Frontage Road & N.B. Slip Ramp at Budler Road.





ALTERNATIVE 7 - Single Point Urban Diamond Interchange at Airport Road with Frontage Roads
Between Renwick & Airport Road. No Change at IL 126.





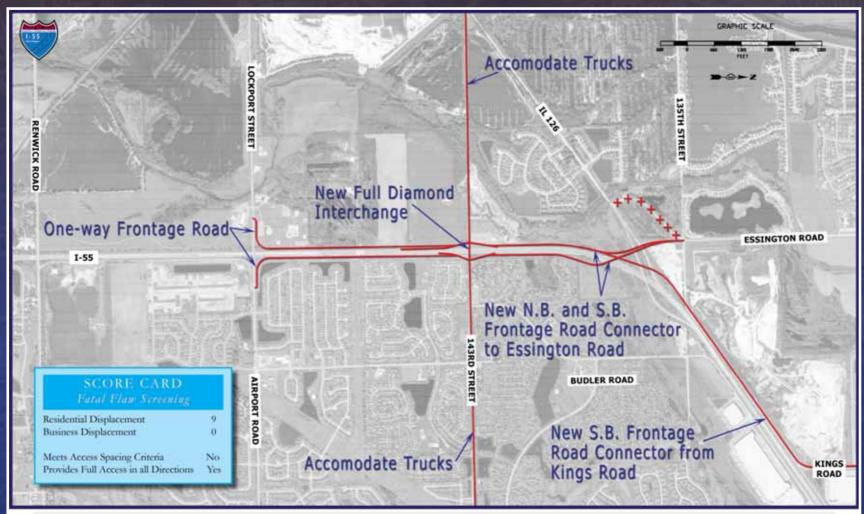
ALTERNATIVE 8 - Diamond Interchange at Airport Road & Full Access at IL 126 Interchange with 143rd Street Connector.





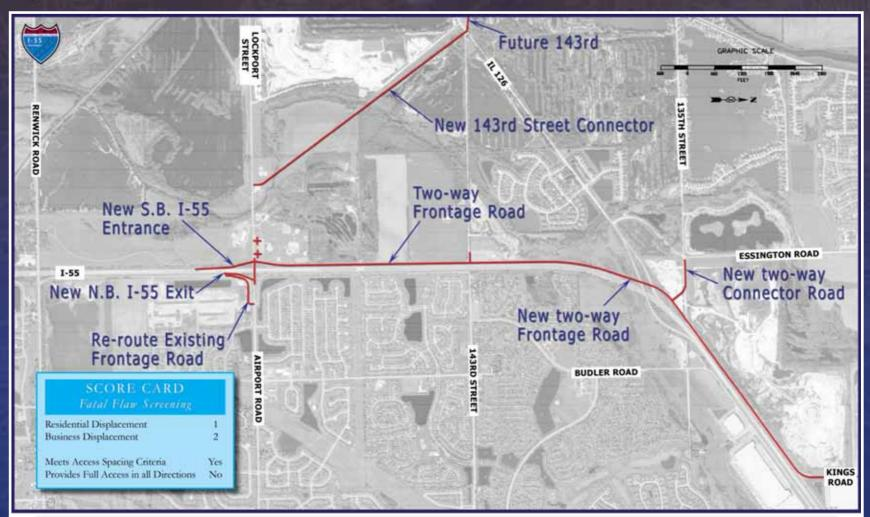
ALTERNATIVE 9 - Slip Ramps at Kings Road to SB I-55, at 143rd Street to SB I-55 & at Airport Road to NB I-55. Provide 143rd Street Overpass at I-55. Assume NB I-55 Exit at Airport Road.





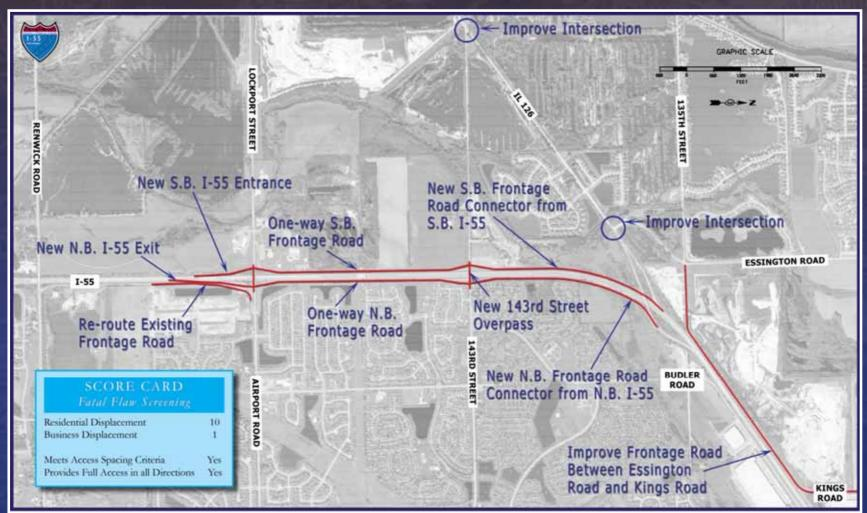
ALTERNATIVE 10 - Diamond Interchange at 143rd Street with One-way Frontage Roads Between Airport Road & Essington Road. SB Frontage Road from Kings Road to 143rd Street Interchange.





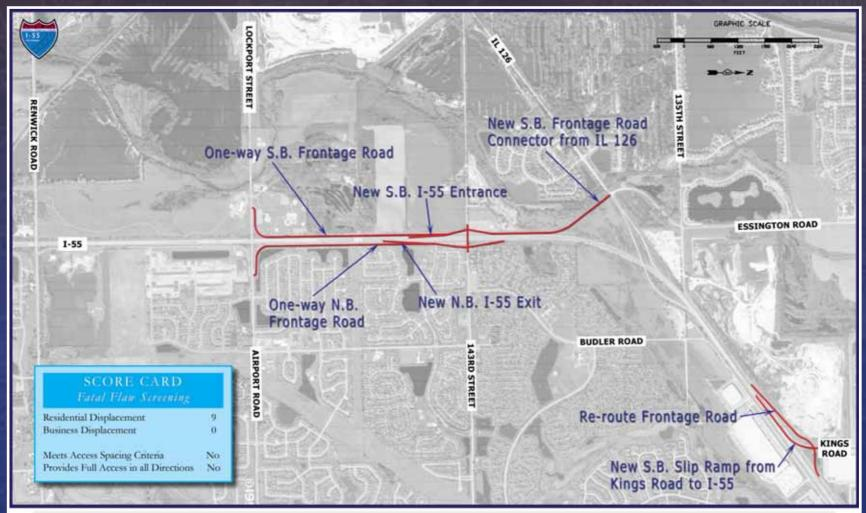
ALTERNATIVE 11 - Half Diamond Interchange at Airport Road with Frontage Roads from Kings Road to Airport Road. Includes 143rd Street Connector. No Change at IL 126.





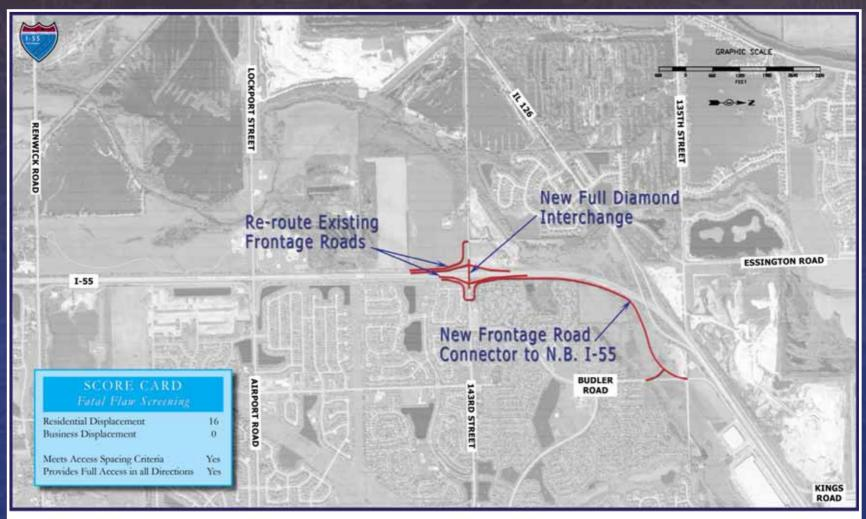
ALTERNATIVE 12 - Spread Diamond Interchange at Airport Road & IL 126 with One-way Frontage Roads from Airport Road to IL 126. Provide 143rd Street Overpass at I-55 & Improve Frontage Roads from Kings Road to 135th Street.





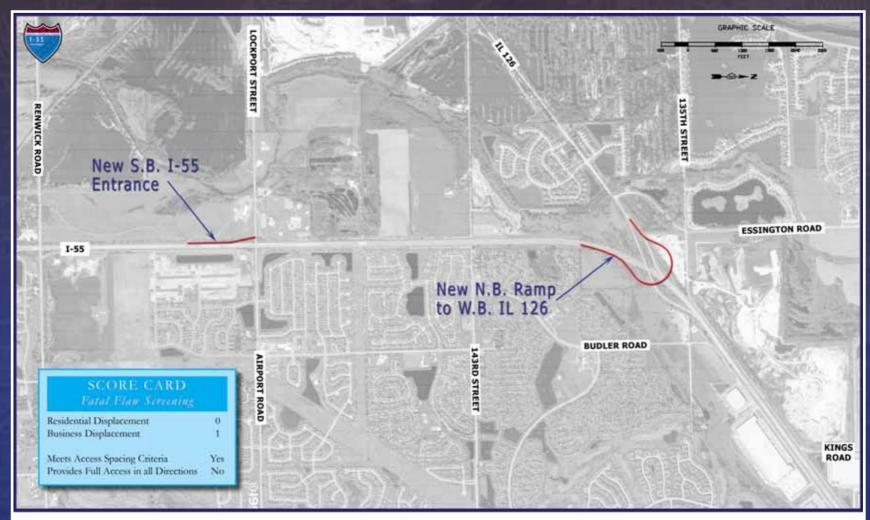
ALTERNATIVE 13 - Spread Diamond Interchange at 143rd Street and IL 126.
Includes Slip Ramp from Kings Road to SB I-55.





ALTERNATIVE 14 - Diamond Interchange at 143rd Street with Frontage Road Between 143rd Street & Normantown Road.





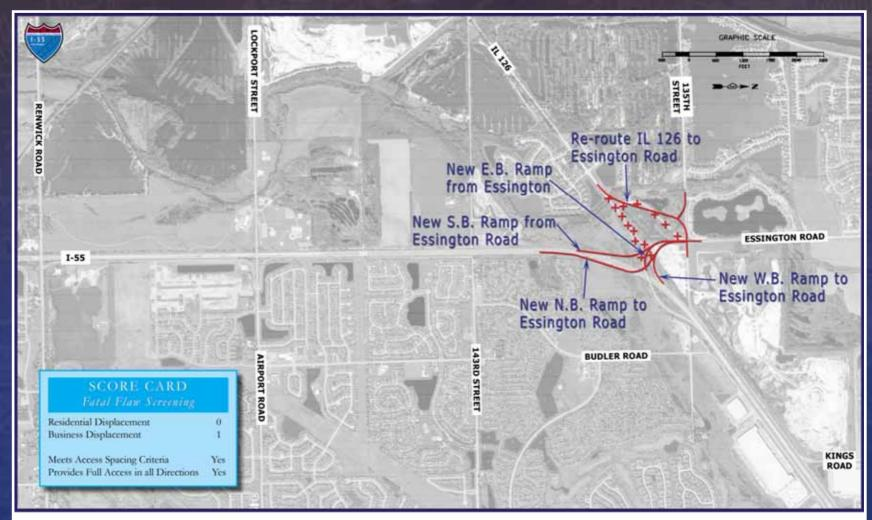
ALTERNATIVE 15 - NB I-55 Exit to WB IL 126 & Airport Road Entrance to SB I-55.





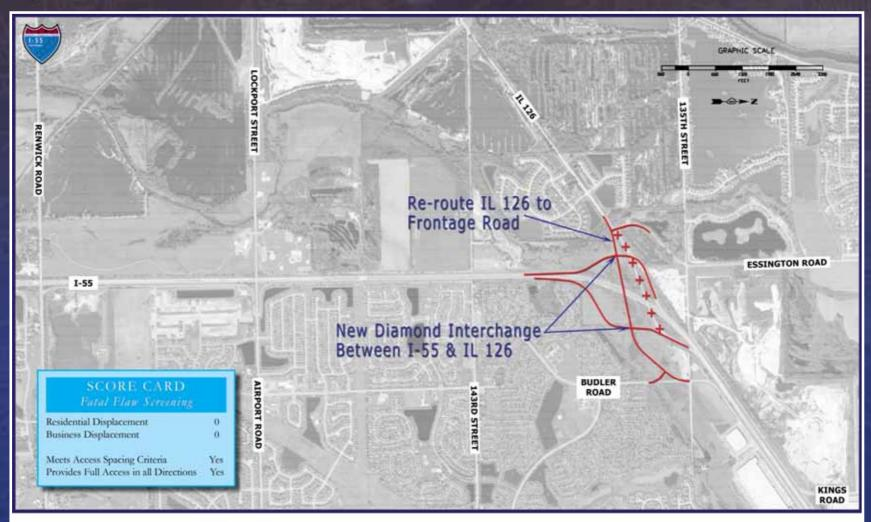
ALTERNATIVE 16 - Full Access Interchange at IL 126.





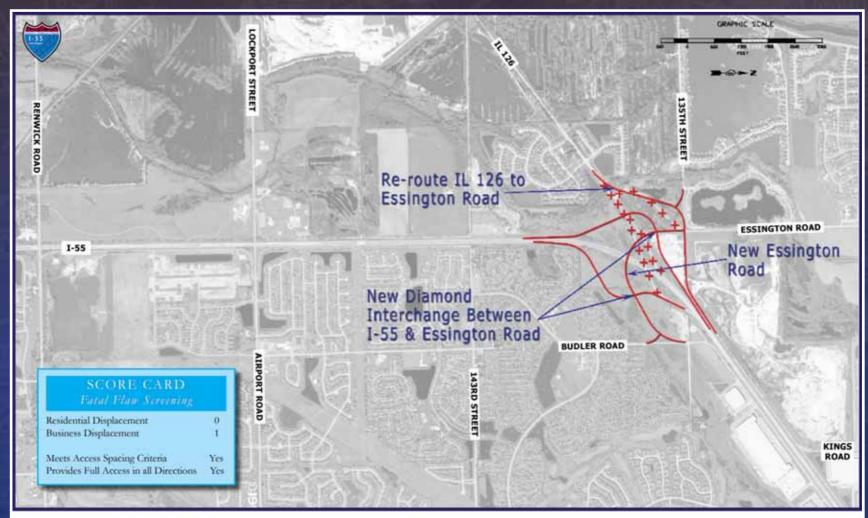
ALTERNATIVE 17 - Full Access Interchange at Essington Road.





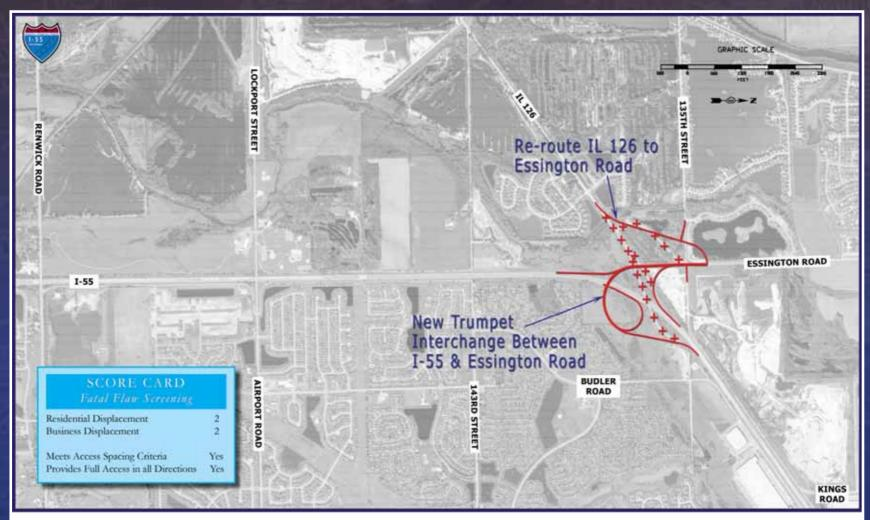
ALTERNATIVE 18 - Diamond Interchange at IL 126 with Budler Road Connector.





ALTERNATIVE 19 - Diamond Interchange at Essington Road with Budler Road & IL 126 Connectors.





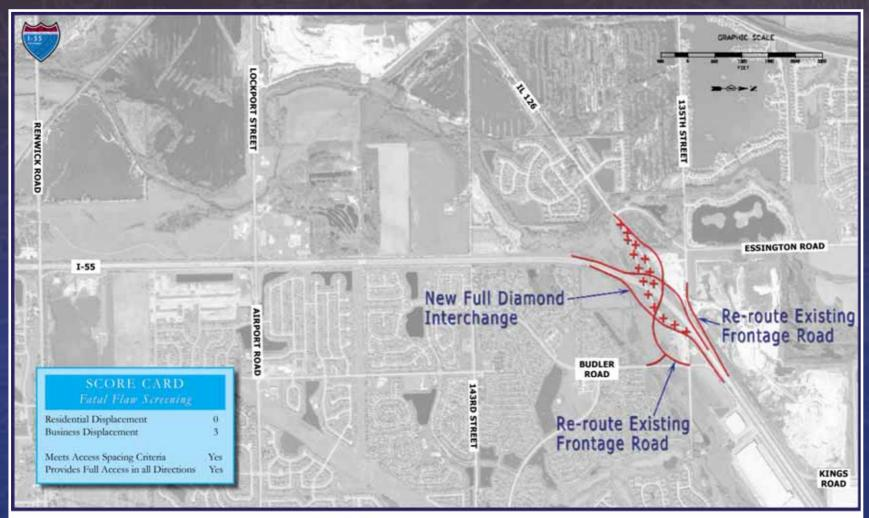
ALTERNATIVE 20 - Trumpet Interchange at Essington Road with IL 126 Connector.





ALTERNATIVE 21 - Full Access Interchange at IL 126 with Essington Road Connector.





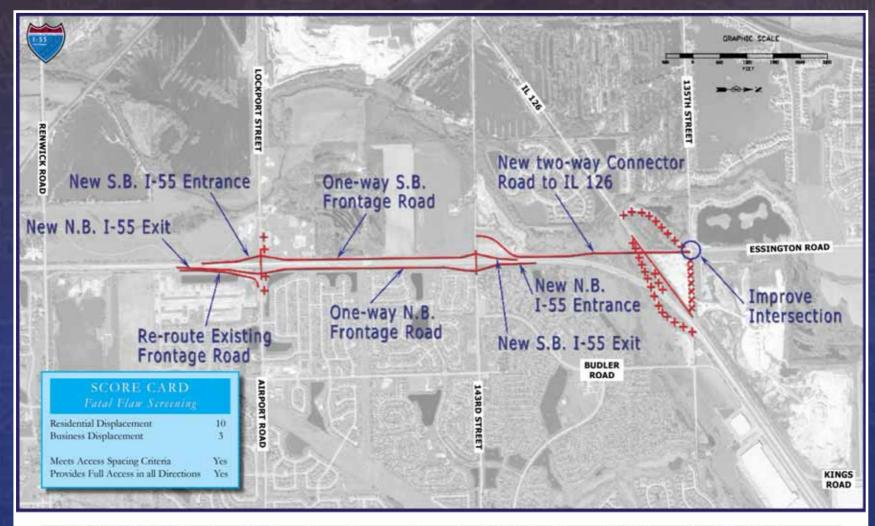
ALTERNATIVE 22 - New Interchange at IL 126.





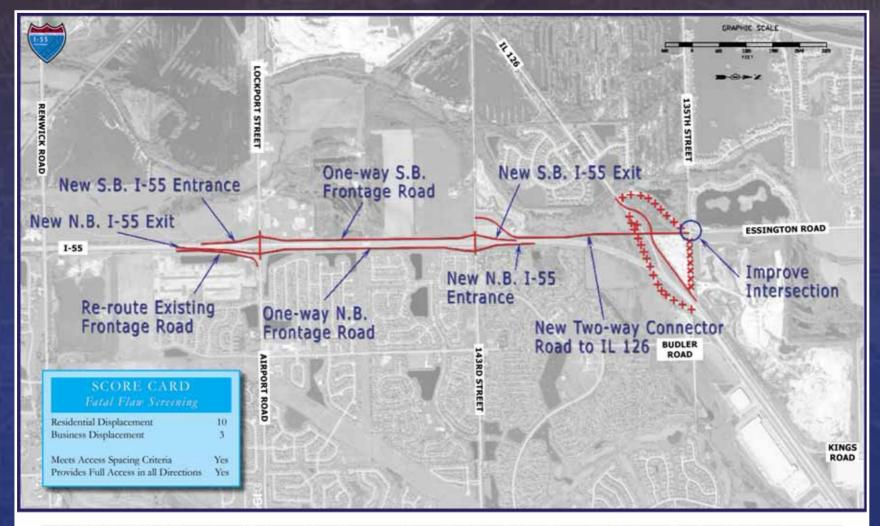
ALTERNATIVE 23 - Frontage Road on West Side of I-55 from Essington Road Intersection with IL 126 to Airport Road.





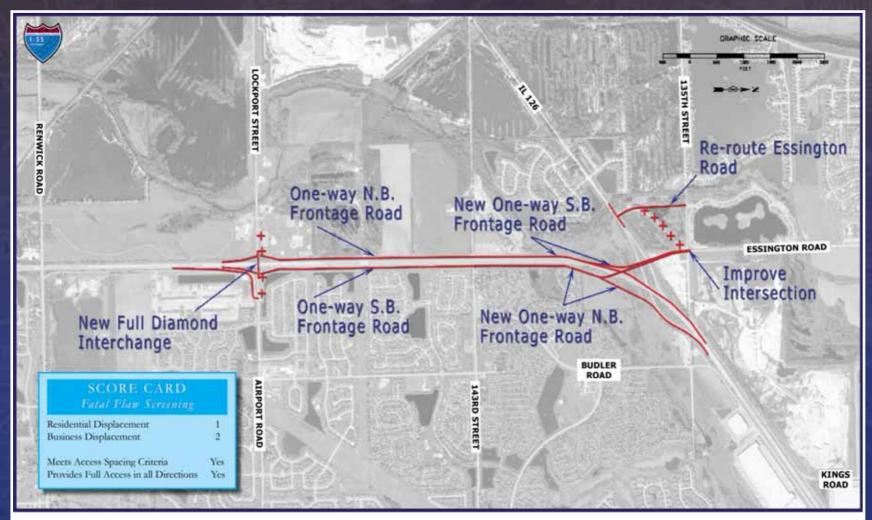
ALTERNATIVE 24 - Spread Diamond Interchange at Airport Road & 143rd Street with Essington Road IL 126 Connectors.





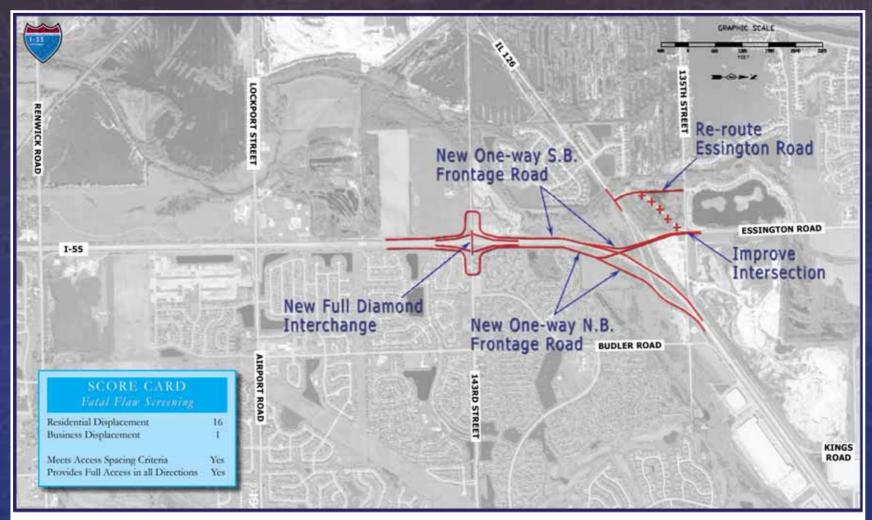
ALTERNATIVE 25 - Spread Diamond Interchange at Airport Road & 143rd Street with Essington Road & IL 126 Connectors.





ALTERNATIVE 26 - Spread Diamond Interchange at Airport Road & IL 126 with Frontage Road Connection.





ALTERNATIVE 27 - Diamond Interchange at 143rd Street with Frontage Road Connection & IL 126 Connection.



#### **Fatal Flaw Screening Results**

ALTERNATES THAT HAVE A FATAL FLAW: 1, 2, 4, 6, 9, 10, 12, 13, 14, 15, 20, 24, 25, 27

ALTERNATES TO BE CARRIED FORWARD: 3, 5, 7, 8, 11, 16, 17, 18, 19, 21, 22, 23, 26



### **Next Steps**

- Public Meeting
- Purpose and Need Screening
- CAG Meeting #5









## Thank You









### **Open Meeting**

#### **Open for Public Comment**

Comments received by 2/14/2012 will become part of the public meeting record

airportand126study.com



